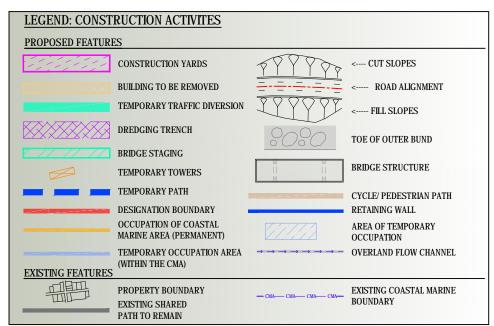
## PLAN SET 11 CONSTRUCTION ACTIVITIES

	EAST WEST LINK DRAWING REGISTER						
DWG NUMBER	DRAWING TITLE	CURRENT REVISION	DATE AND REVISION			ΟN	
			1/12/2016	14/12/2016			
	PLAN SET 11 - CONSTRUCTION ACTIVITIES						
AEE-CA-001	CONSTRUCTION ACTIVITIES - EAST WEST LINK - DRAWING INDEX, NOTES AND LEGEND	1	0	1			
AEE-CA-100	CONSTRUCTION ACTIVITIES - EAST WEST LINK - OVERVIEW PLAN	1	0	1			
AEE-CA-101	CONSTRUCTION ACTIVITIES - SH20/NEILSON STREET INTERCHANGE - SHEET 1	0	0				
AEE-CA-102	CONSTRUCTION ACTIVITIES - NEILSON STREET INTERCHANGE - SHEET 2	0	0				
AEE-CA-103	CONSTRUCTION ACTIVITIES - EAST WEST LINK/GALWAY STREET - SHEET 3	0	0				
AEE-CA-104	CONSTRUCTION ACTIVITIES - EMBANKMENT - SHEET 4	0	0				
AEE-CA-105	CONSTRUCTION ACTIVITIES - EMBANKMENT - SHEET 5	0	0				
AEE-CA-106	CONSTRUCTION ACTIVITIES - EMBANKMENT/ANNS CREEK - SHEET 6	0	0				
AEE-CA-107	CONSTRUCTION ACTIVITIES - ANNS CREEK - SHEET 7	1	0	1			
AEE-CA-108	CONSTRUCTION ACTIVITIES - ANNS CREEK/SYLVIA PARK ROAD - SHEET 8	1	0	1			
AEE-CA-109	CONSTRUCTION ACTIVITIES - ANNS CREEK/SYLVIA PARK RAMPS - SHEET 9	1	0	1			
AEE-CA-110	CONSTRUCTION ACTIVITIES - SH1/SYLVIA PARK RAMPS - SHEET 10	0	0				
AEE-CA-111	CONSTRUCTION ACTIVITIES - SH1/PANAMA ROAD - SHEET 11	0	0				
AEE-CA-112	CONSTRUCTION ACTIVITIES - SH1/OTAHUHU CREEK - SHEET 12	0	0				
AEE-CA-113	CONSTRUCTION ACTIVITIES - PRINCES STREET INTERCHANGE - SHEET 13	0	0				
AEE-CA-114	CONSTRUCTION ACTIVITIES - NEILSON STREET INTERCHANGE - LOCAL ROADS - SHEET 14A AND 14B	0	0				
AEE-CA-115	CONSTRUCTION ACTIVITIES - CAPTAIN SPRINGS ROAD/ PORTS LINK - SHEET 15A AND 15B	0	0				
AEE-CA-116	CONSTRUCTION ACTIVITIES - EMBANKMENT - SHEET 16	0	0				-
AEE-CA-201	CONSTRUCTION ACTIVITIES - SH1/PANAMA ROAD - BRIDGE STAGING PLAN	0	0				
AEE-CA-202	CONSTRUCTION ACTIVITIES - SH1/OTAHUHU CREEK - BRIDGE STAGING PLAN	0	0				
AEE-CA-203	CONSTRUCTION ACTIVITIES - PRINCES STREET INTERCHANGE - BRIDGE STAGING PLAN	0	0				



CONSTRUCTION ACTIVITIES PLANS, REFER DRAWINGS AEE-CA-101 TO AEE-CA-116

1	ISSUED FOR CONSENT - GSR GRADE SEPARATION	JM	NN\*	PK\*	14/12/2016
0	ISSUED FOR CONSENT	AR	NN\*	PK\*	01/12/2016
No.	Issued Status	Drawn	Check'd	App'd	Date

DISCLAIMER
This drawing is first purpose of supporting applications under the RMA for resource consents and designations.
All informations bown is subject to firal design Areas and measurements are subject to survey.
Where the designs conflict with conditions the conditions we prevail. This Drawing must not be used for construction



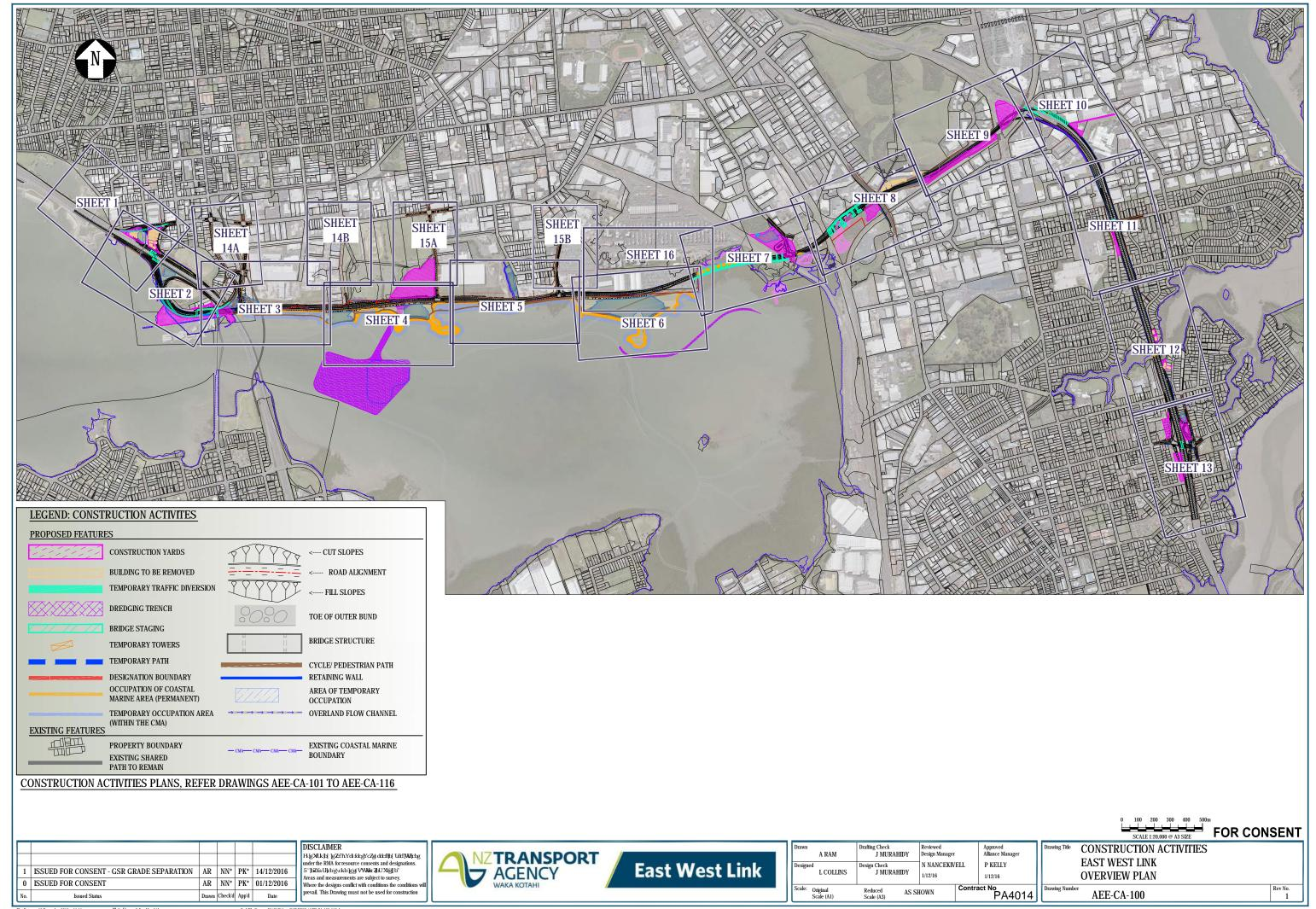
East West Link

Drawn	awn Drafting Check Reviewed Design Manager			Approved Alliance Manager		
Designe	L COLLINS	Design Check J MURAHIDY		N NANCEKIVELL 1/12/16		P KELLY 1/12/16
Scale:	Original Scale (A1)	Reduced A Scale (A3)	S SI	HOWN	Contract No PA4014	

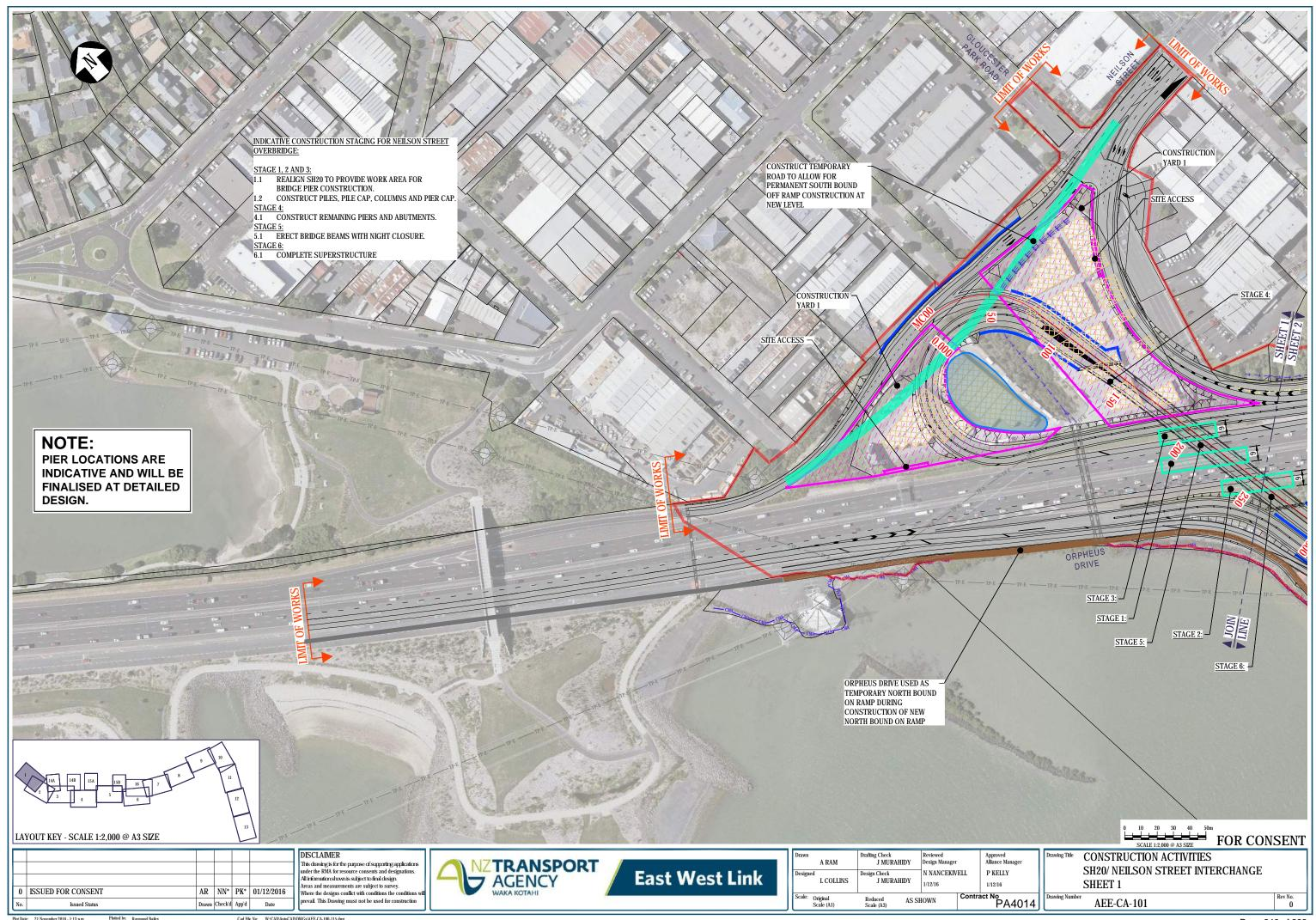
Drawing Title CONSTRUCTION ACTIVITES
EAST WEST LINK
DRAWING INDEX, NOTES AND LEGEND

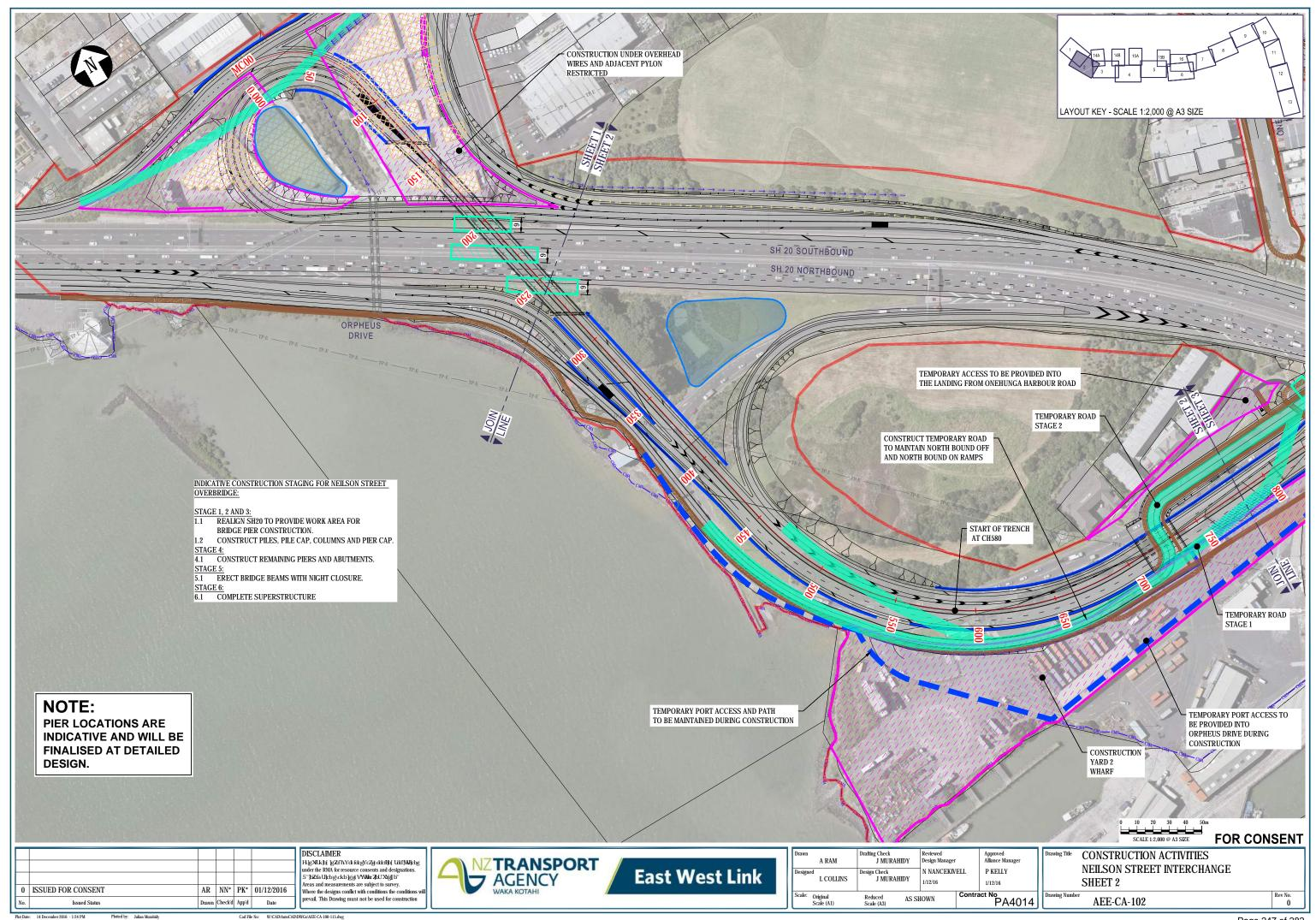
Drawing Number AEE-CA-001 Rev No. 1

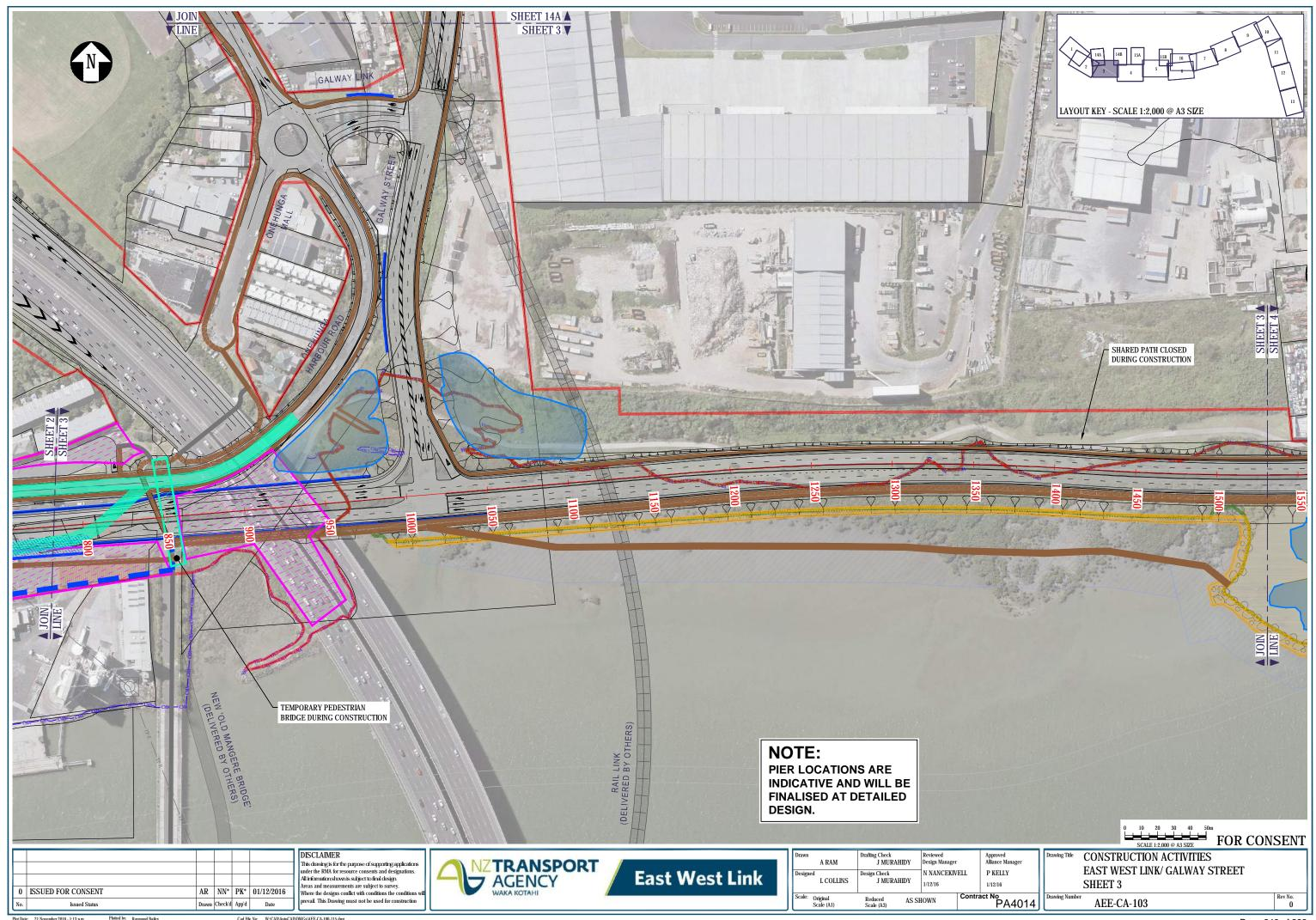
Plot Date: 8 December 2016 - 1:21 n.m. Plotted by: Aieshni Ram Cad File No: W:CAD/AutoCAD/DWGsAEE-CA-00

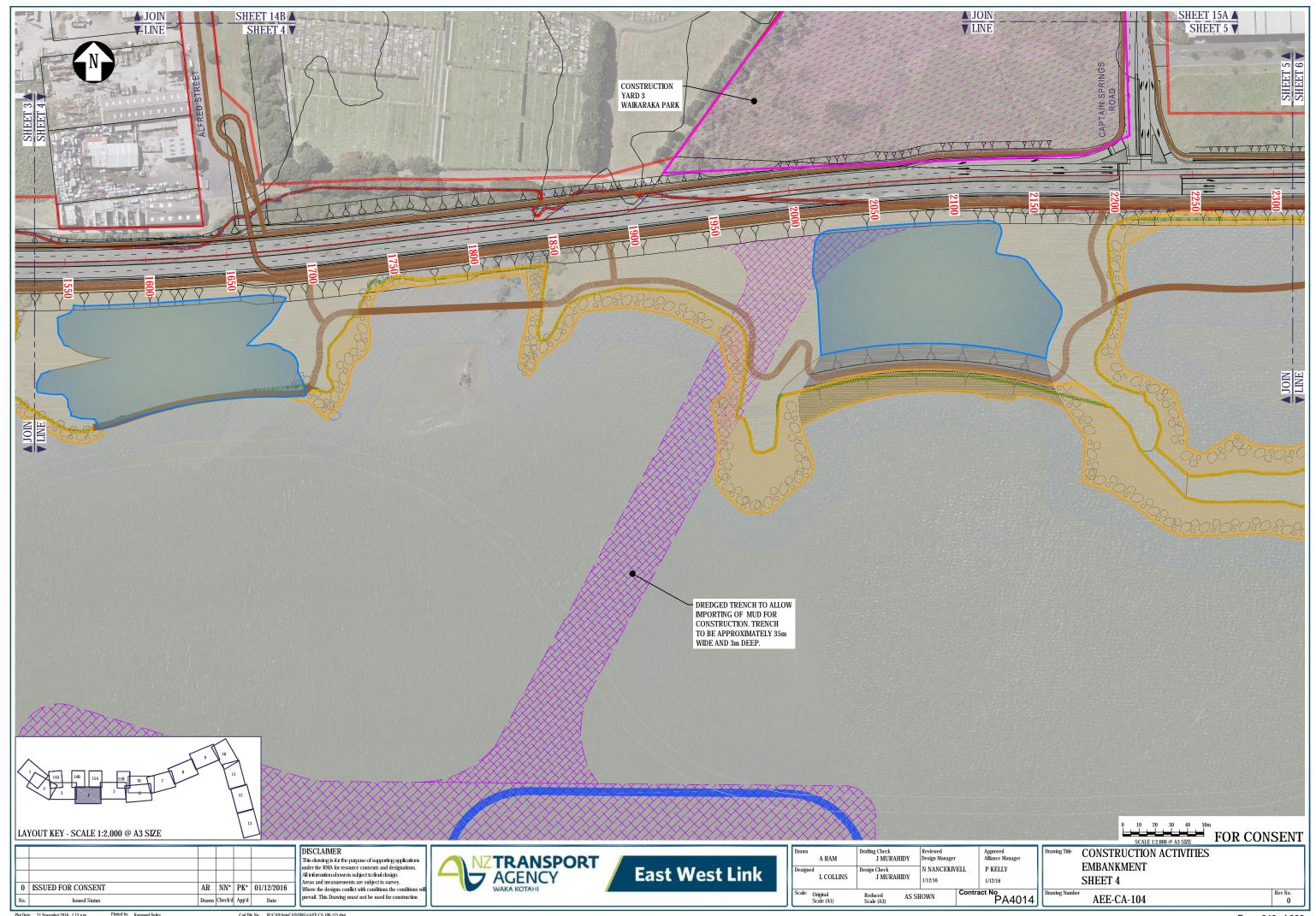


Plot Date: 12 December 2016 - 11:11 a.m. Plotted by: Julian Murahidy Cad File No: W:CAD Auto CAD DWGs AEE CA-100-115.dwg

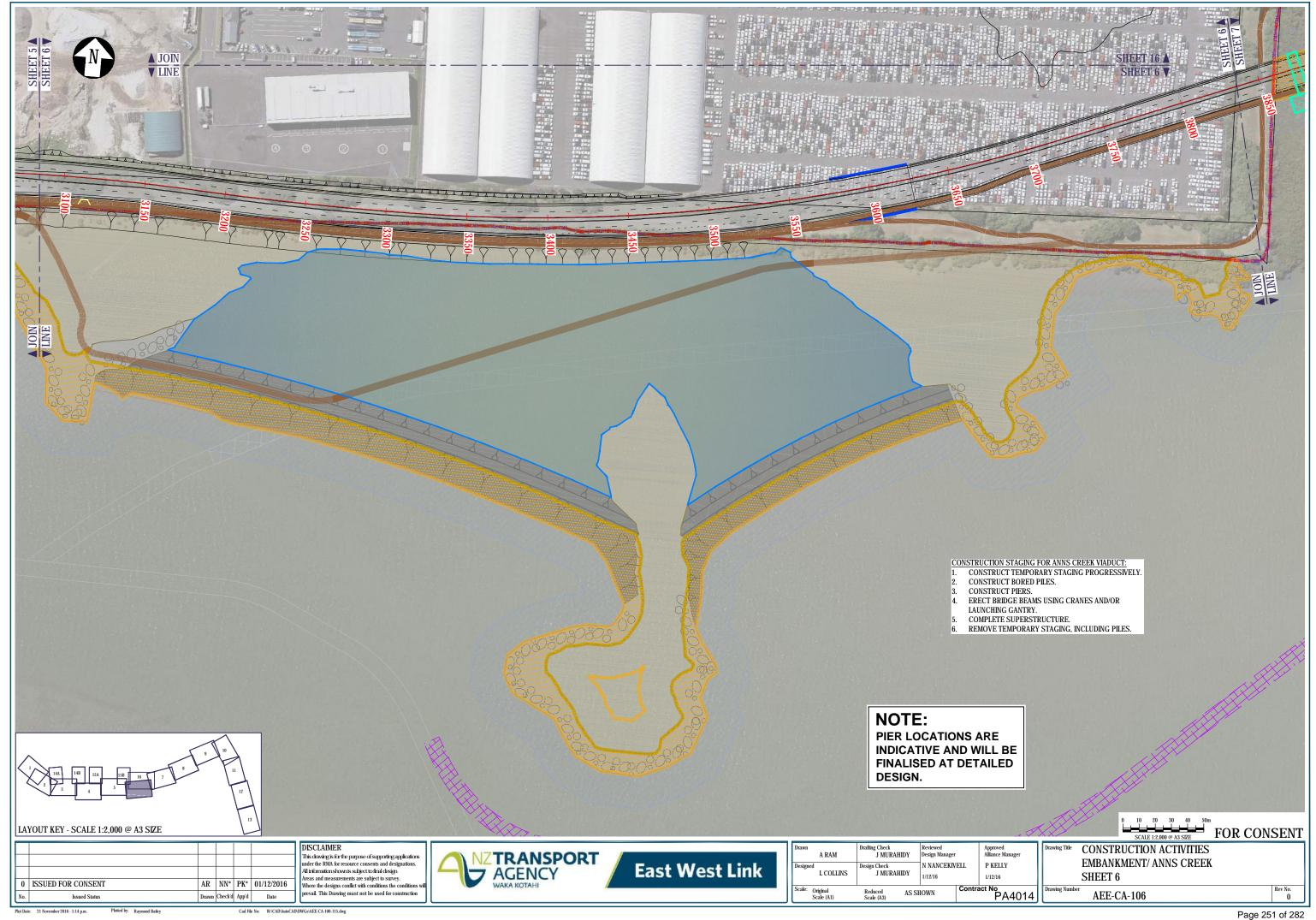


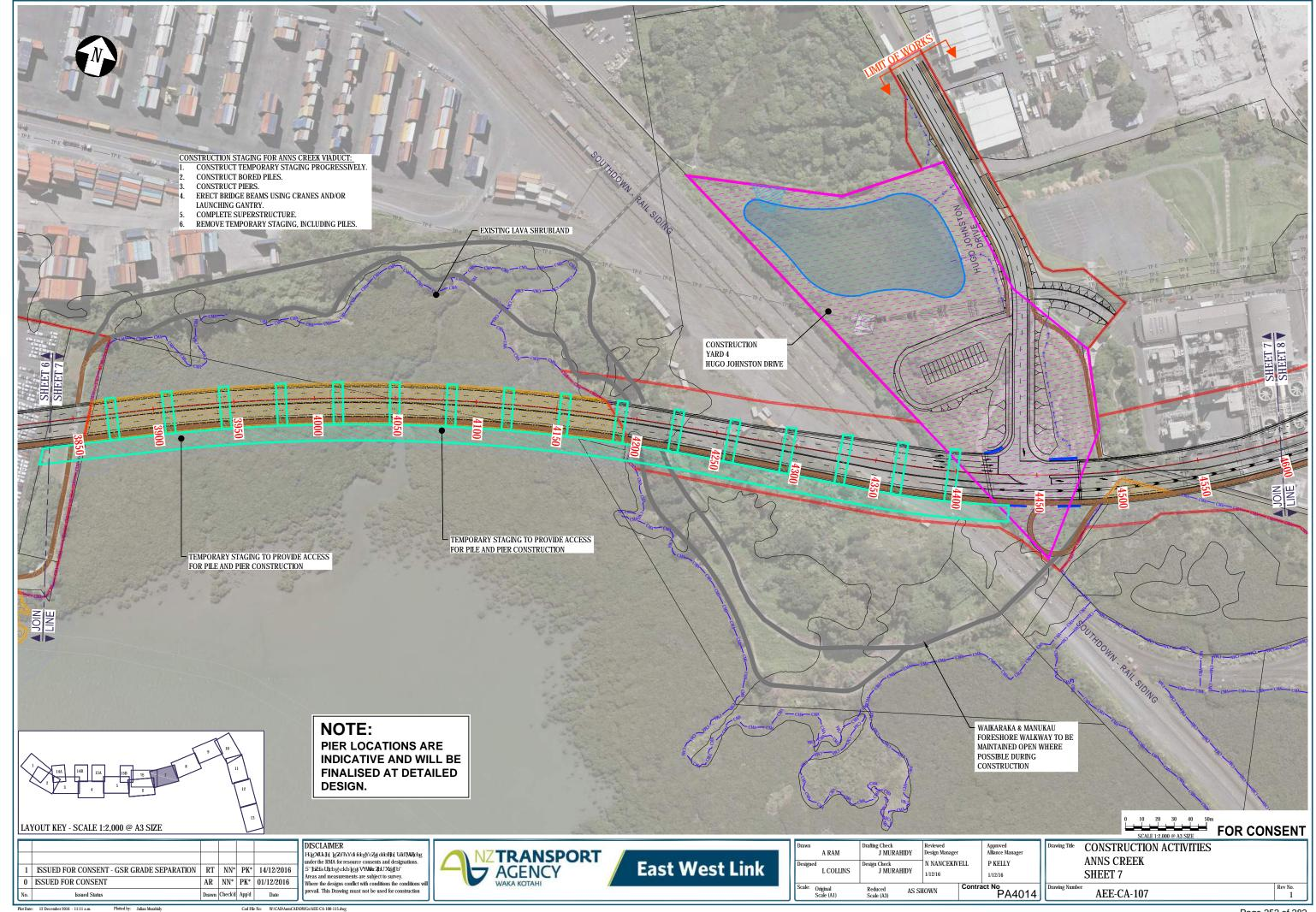




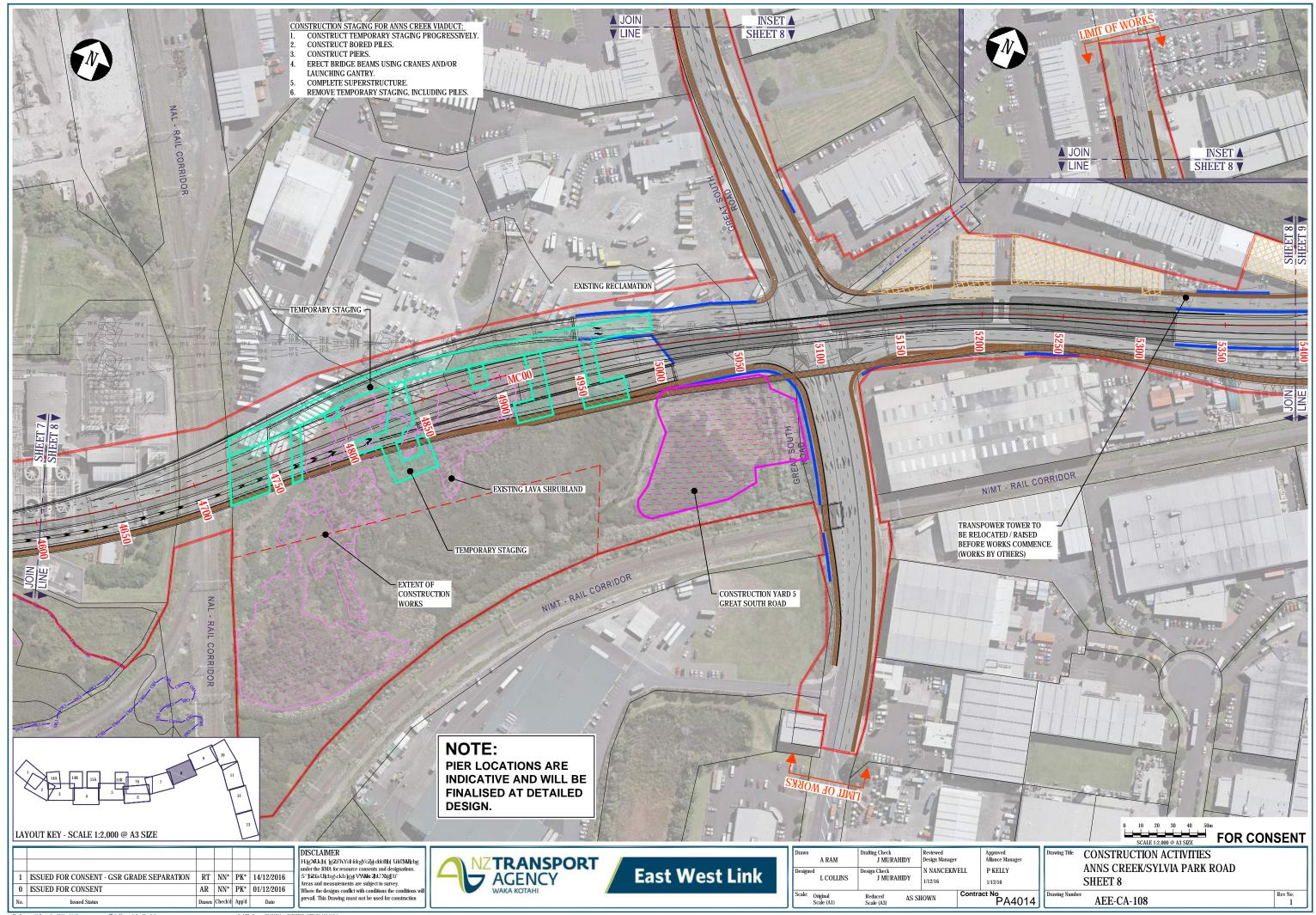


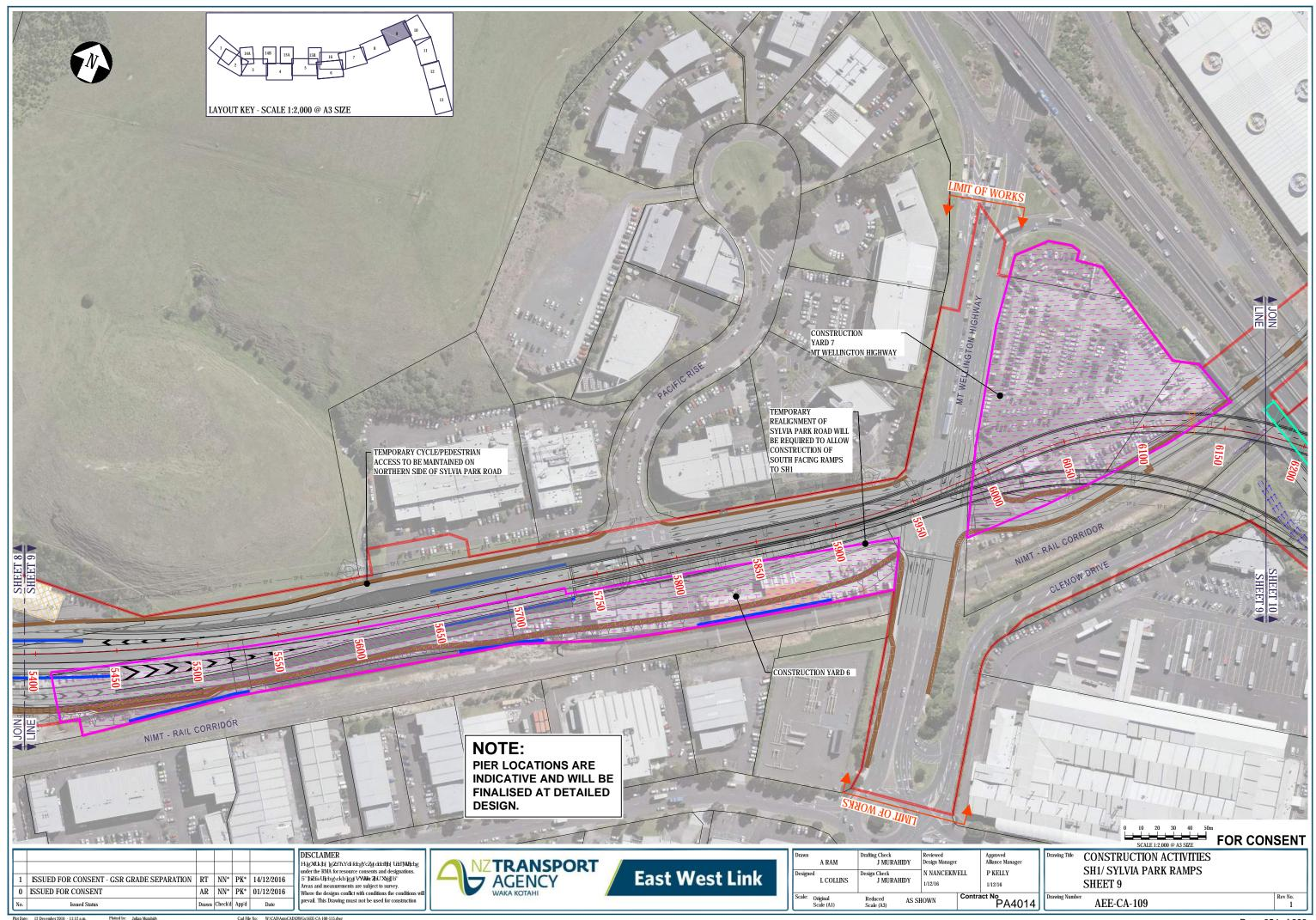


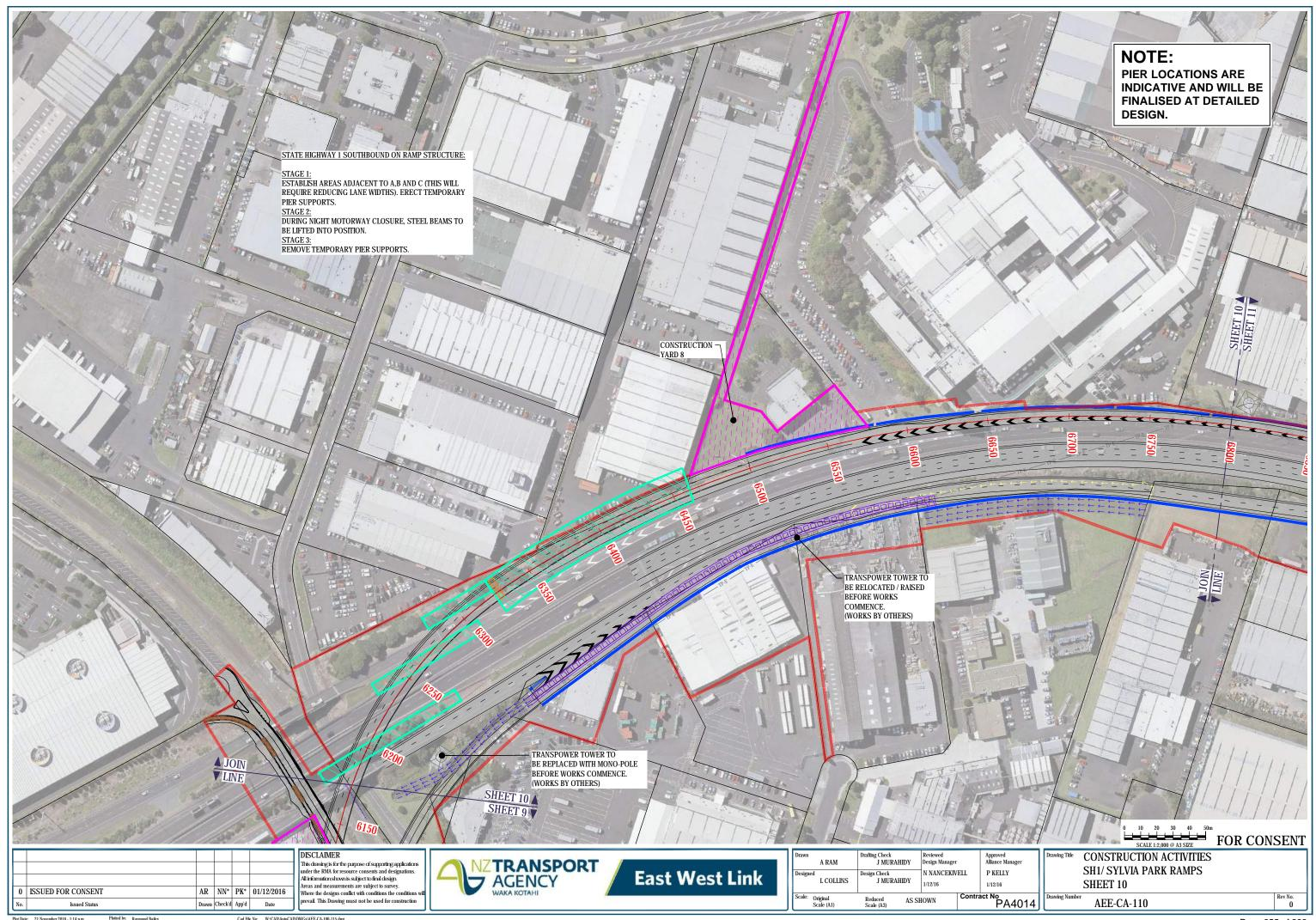


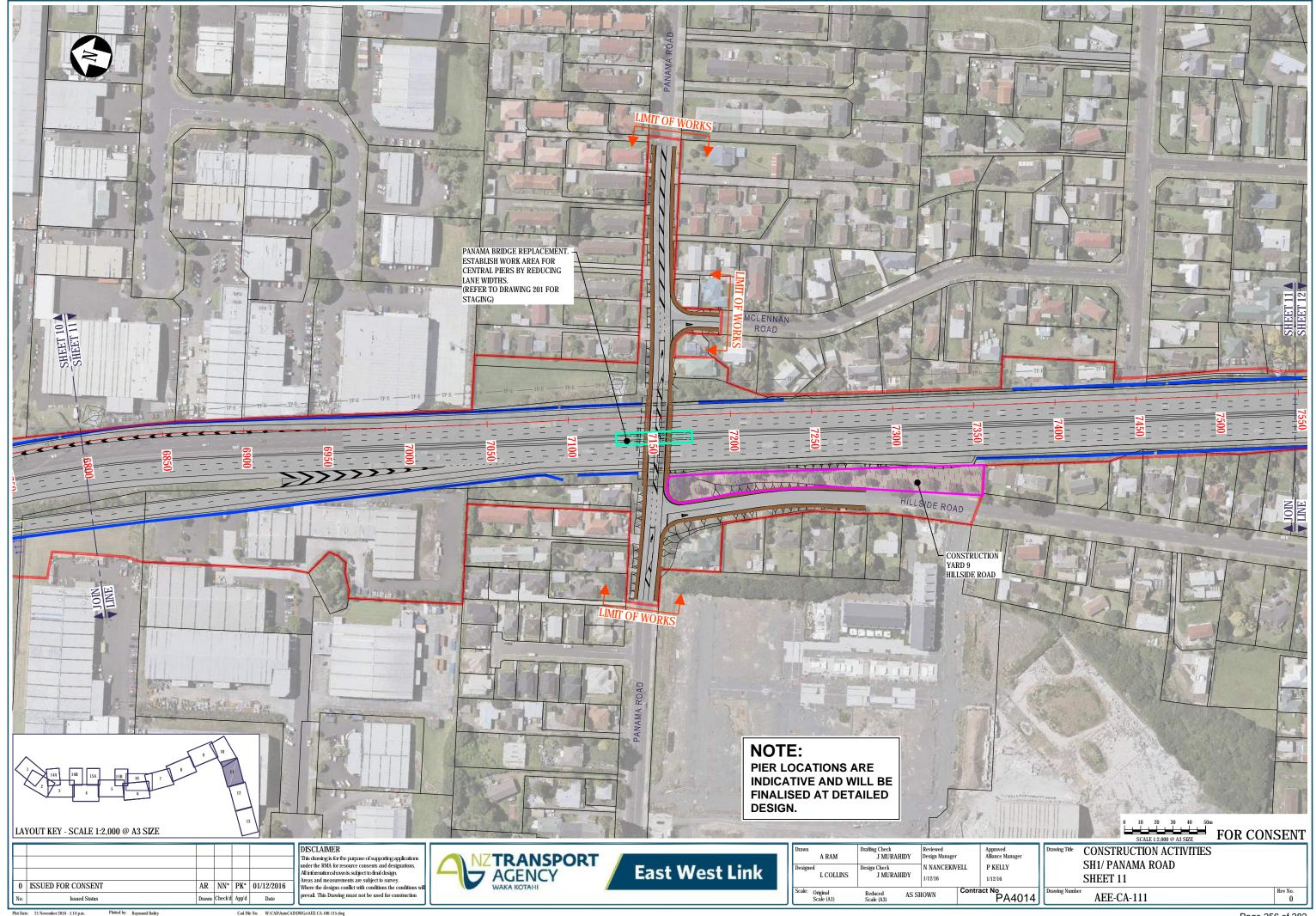


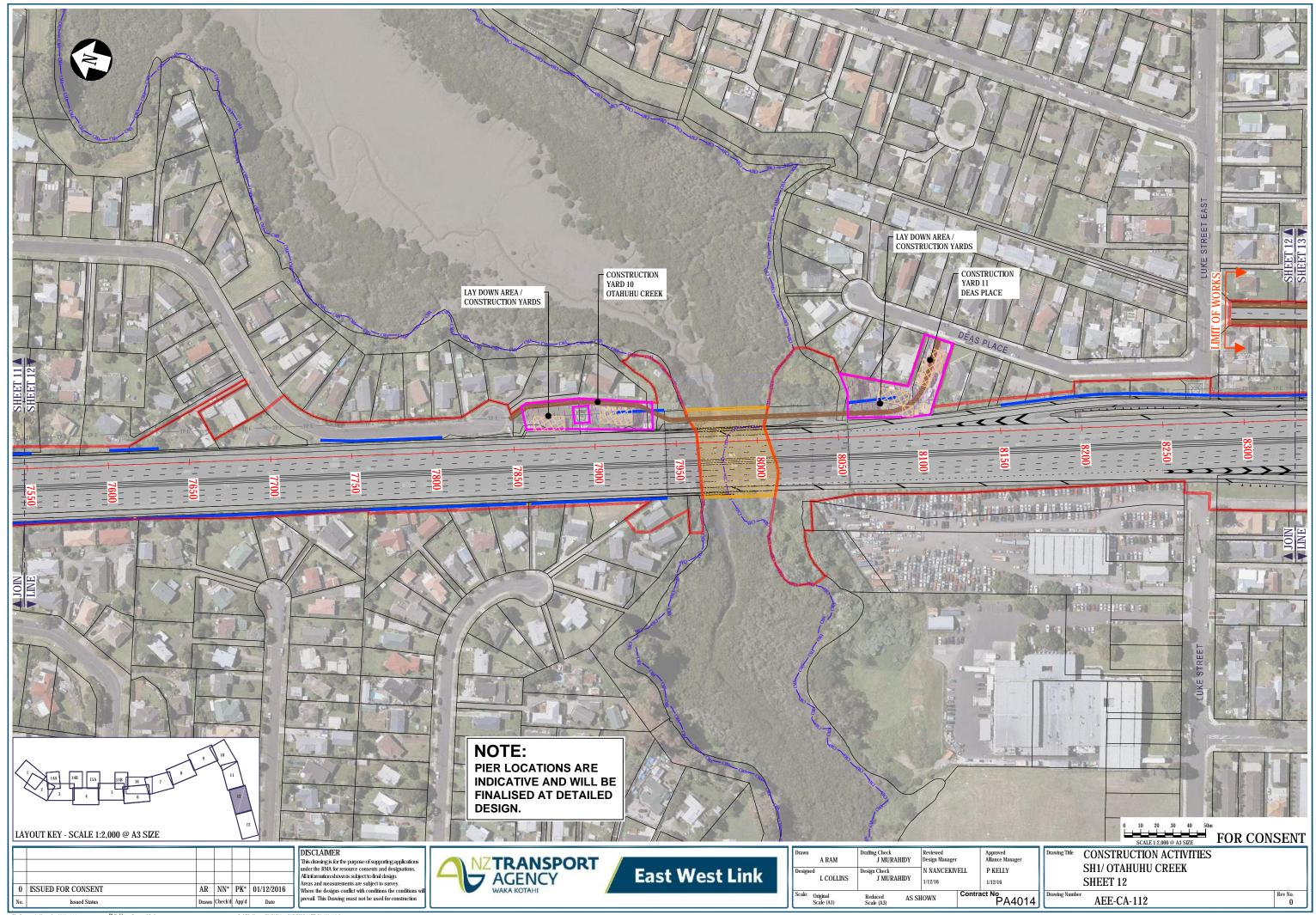
Plot Date: 12 December 2016 - 11:11 a.m. Plotted by: Julian Murahidy Cad File No: W:CAD Auto CAD DWGs AEE CA-100-115.dwg

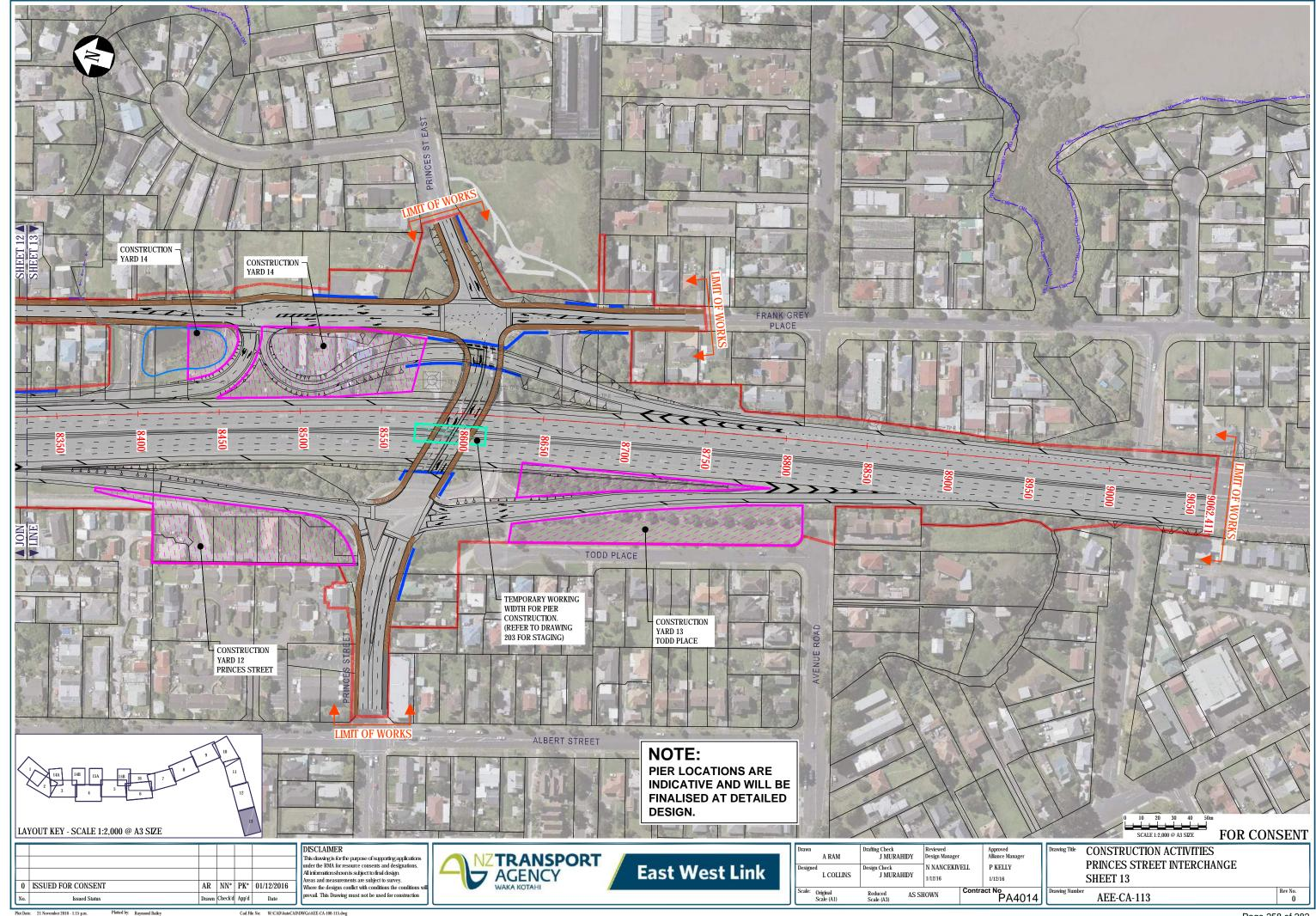


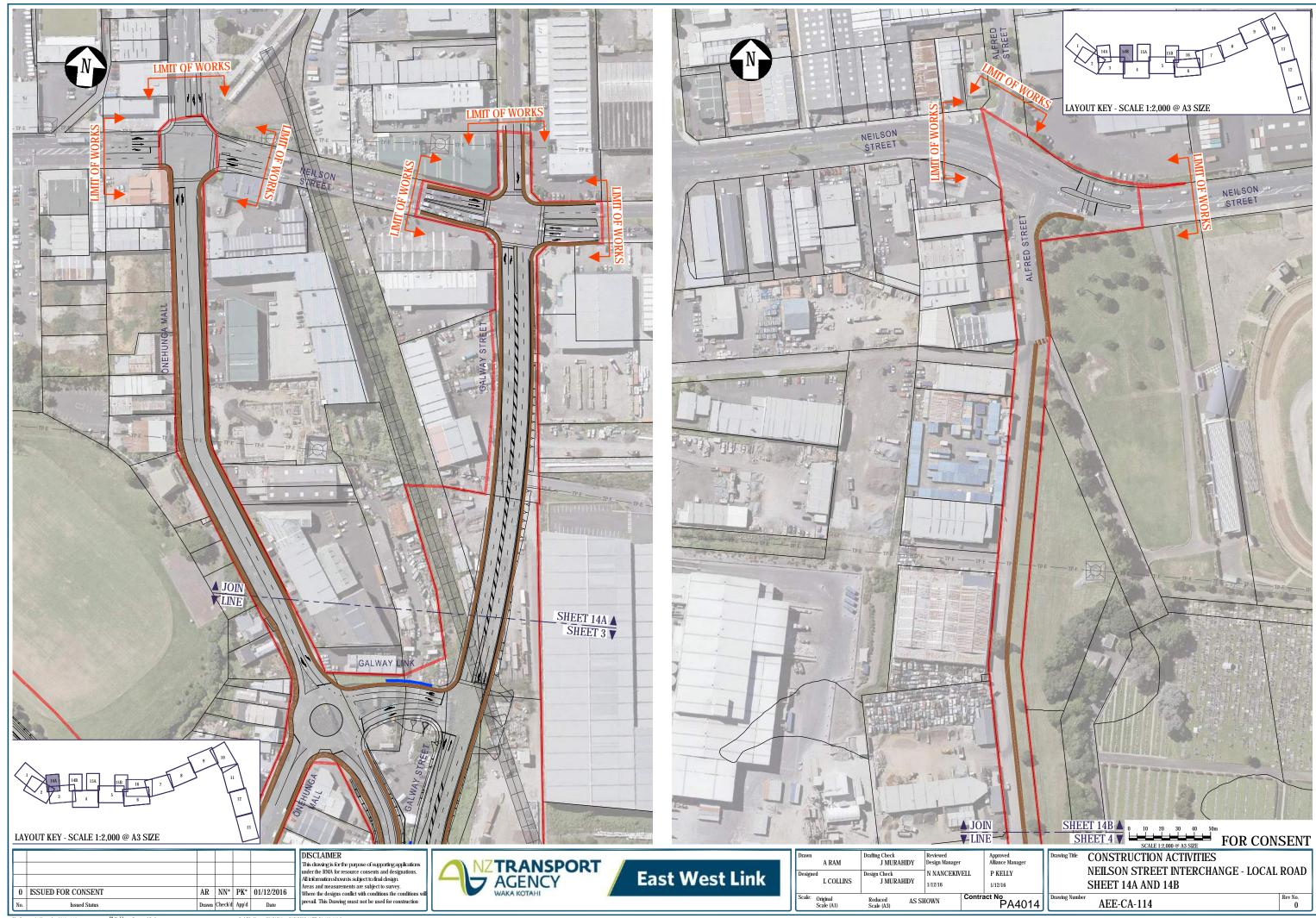


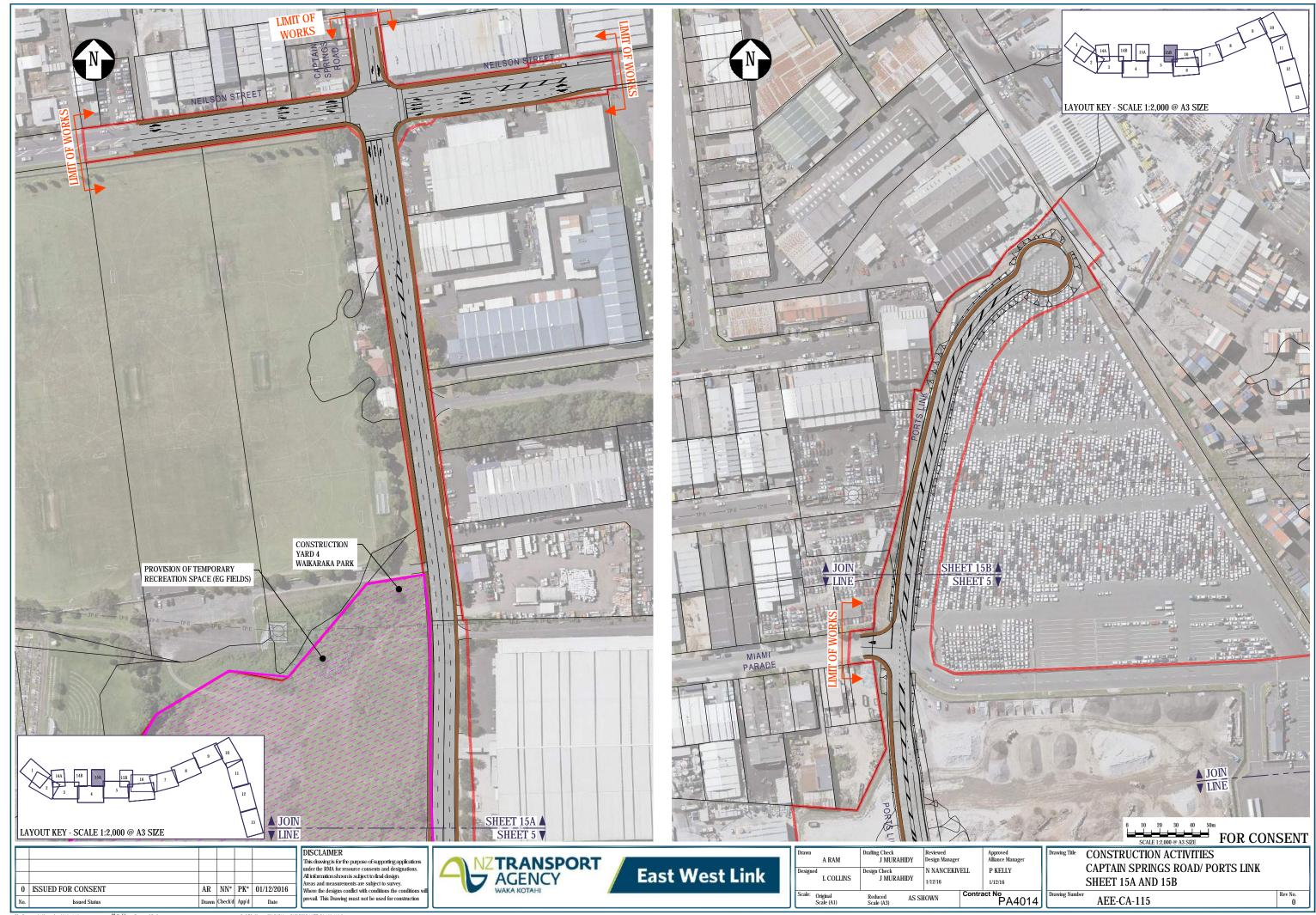


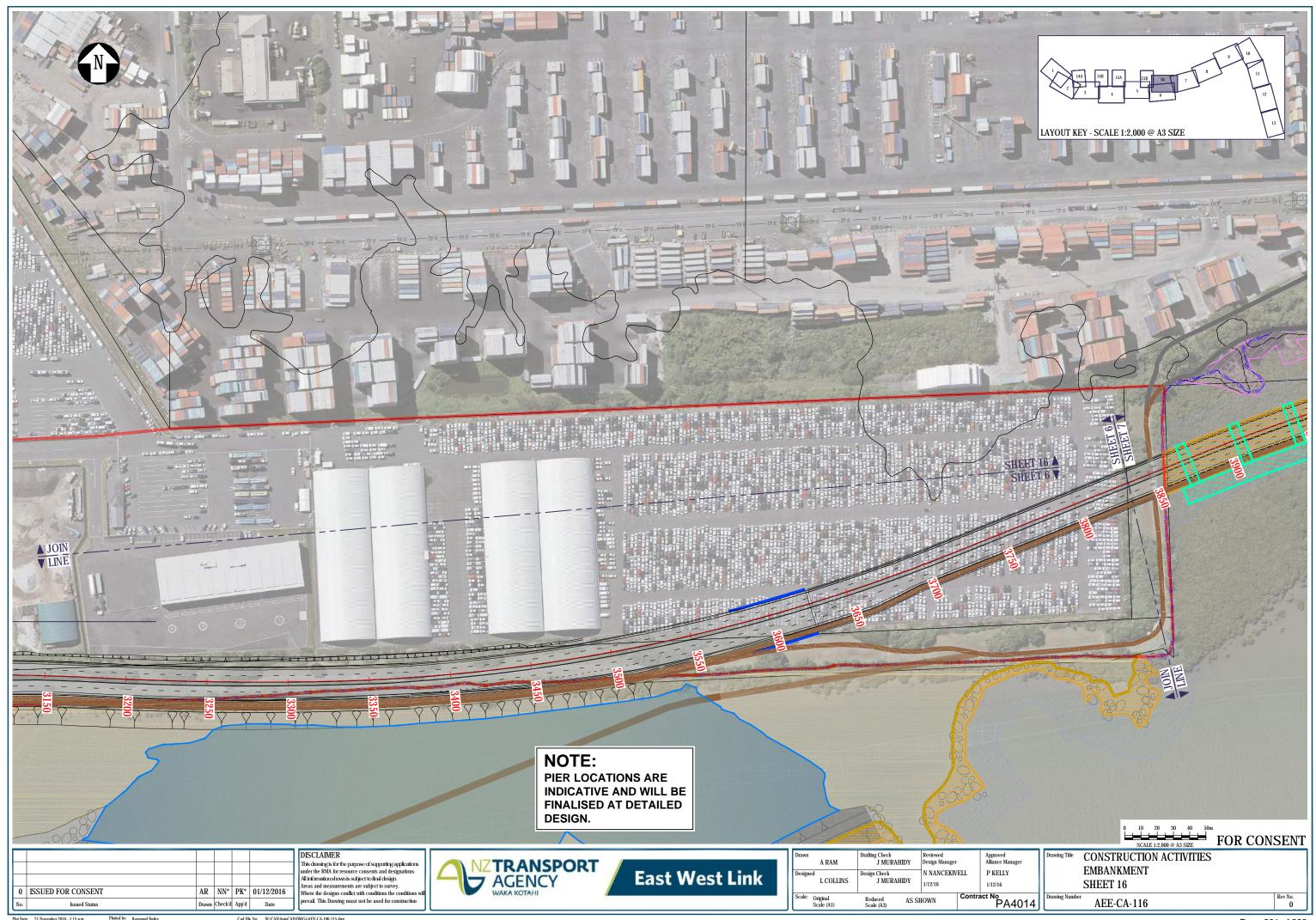


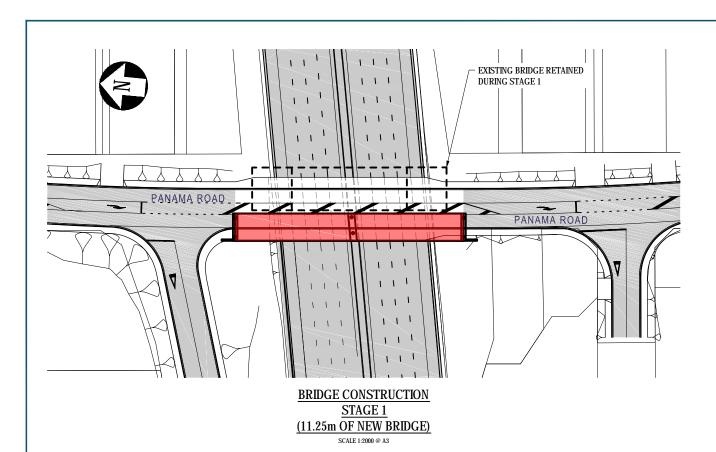


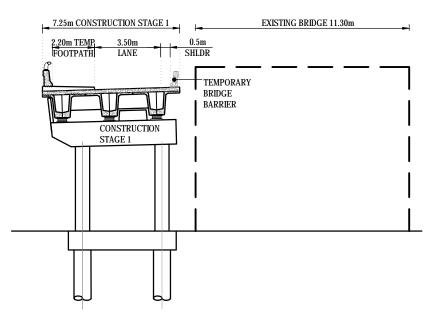




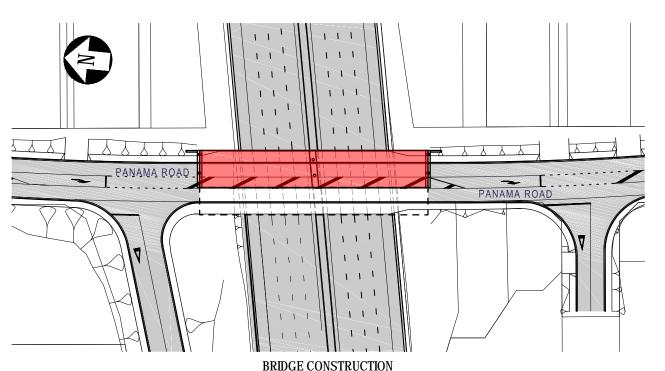






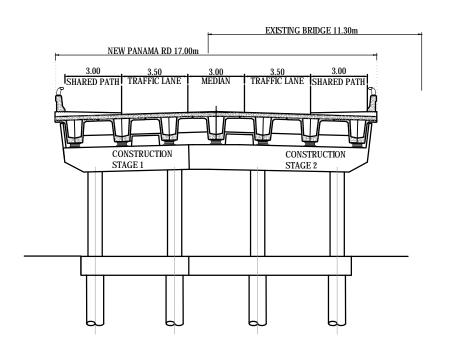


STAGE 1: CONSTRUCT 7.25m OF NEW BRIDGE



STAGE 2

DECONSTRUCT EXISTING, CONSTRUCT REMAINING



STAGE 2: DECONSTRUCT EXISTING, CONSTRUCT REMAINING



E C	0	$\sim$	N	ıc		N	т
Гυ	ידי	CO	I	J	ᆮ	IA	

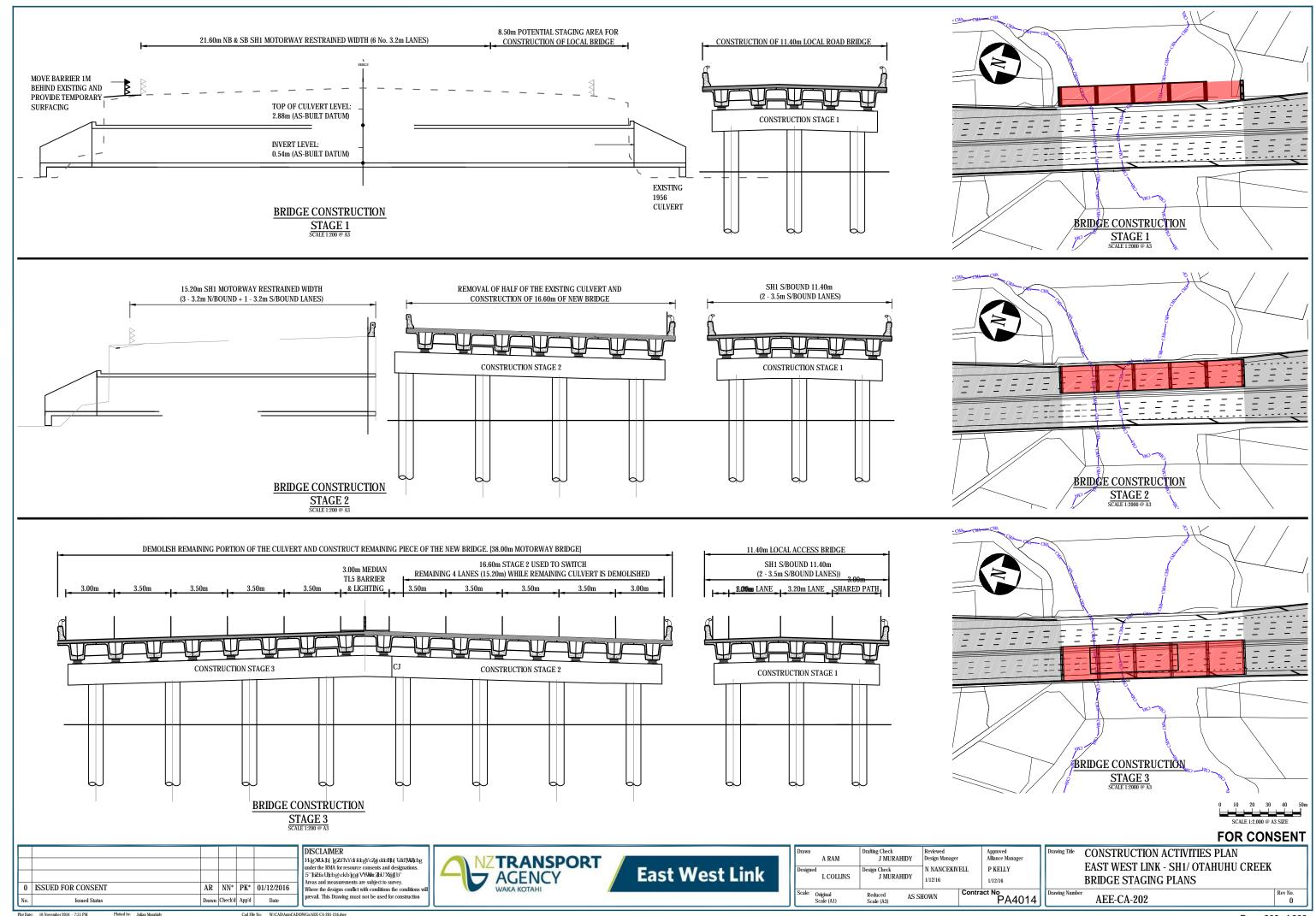
DISCLAIMER
HEXILD EXTINATION OF CONSENSION OF THE CONSENSION OF CONSENSI

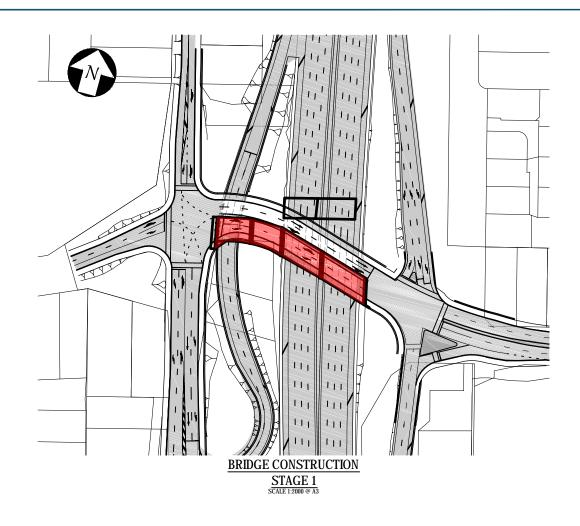


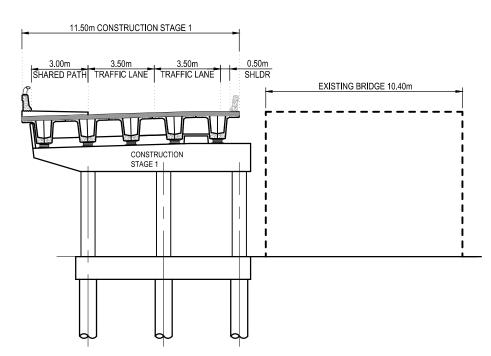


Drawn A RAM  Designed L COLLINS	Drafting Check J MURAHIDY  Design Check J MURAHIDY	Reviewed Design Manager N NANCEKIVELL	Approved Alliance Manager P KELLY	D
Scale: Original Scale (A1)		1/12/16 IOWN Contr	act No PA4014	D

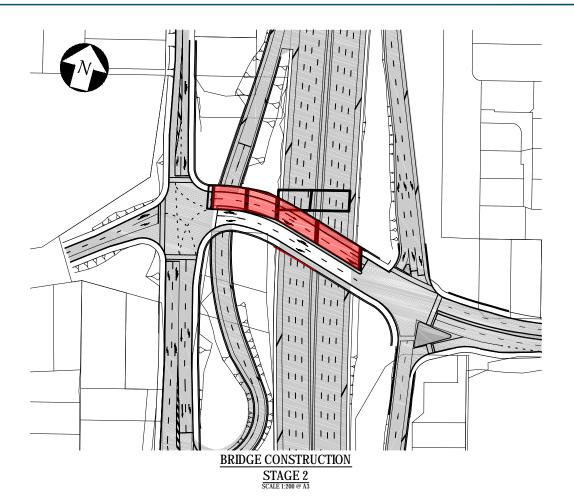
		_
Orawing Title	CONSTRUCTION ACTIVITIES PLAN	
	EAST WEST LINK - SH1/ PANAMA ROAD	
	BRIDGE STAGING PLANS	
Orawing Number	AEE-CA-201	R

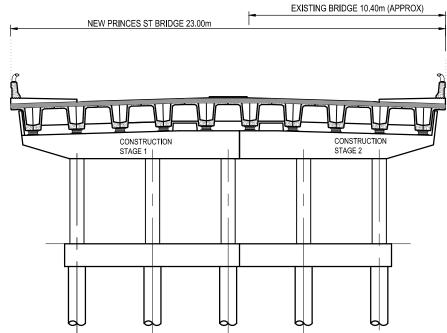






STAGE 1: CONSTRUCT 11.5m OF NEW BRIDGE





STAGE 2: DECONSTRUCT EXISTING, CONSTRUCT REMAINING



0 ISSUED FOR CONSENT AR NN\* PK\* 01/12/2016 Drawn Check'd App'd Date

DISCLAIMER HgXtk by gZfhYd fdrgycZg driffyl UthMrbg under the RMA for resource consents and designations. 5"IzZfa Ulrb'g'ckb'gg VYMIc ZbUXlgl b"



**East West Link** 

Drawn A RAM			Approved Alliance Manager
Designed L COLLINS			P KELLY 1/12/16
Scale: Original Scale (A1)	Reduced AS SE Scale (A3)	IOWN Contra	PA4014

FOR CONSENT CONSTRUCTION ACTIVITIES PLAN EAST WEST LINK - PRINCES ST INTERCHANGE BRIDGE STAGING PLANS AEE-CA-203